04745/eg DOSNO4619/202



PENGAL

Certified that the document is admitted to registration. The signature sheets and the endorsement sheets with this document are the part this documents.

District Sub Registrar-II

3 1 MAY 2023

-:: DEED OF AMALGAMATION ::-

THIS DEED OF AMALGAMATION is made on this 15th day of May, 2023 by and amongst :-

12 02 53 Samaso Jano হাওড়া সিন্তিল কোট

Sneharis maity



3603

Inchanis maity



3604



DI MAN A PORTS District Sub-Registrar-II Howrah



29 MAY 2023

-gan An Daij

- 1. SRI SNEHASIS MAITY (PAN ATVPM2915N) (AADHAAR NO. 9009 1743 3721) son of Sri Gourhari Maity, by faith Hindu, Indian Citizen, by occupation Business, residing at Village Andul (Purbapara), P.O. Andul Mouri, P.S. Sankrail, District Howrah, PIN 711302, hereinafter called and referred to as the party of the **FIRST PART** (which expression and term shall unless excluded by or repugnant to the subject or context be deemed to mean and include all his heirs, executors, successors, administrators and assignees) or the **FIRST PARTY**.
- 2. SMT. PADMARANI MAITY (PAN AIXPM1203G) (AADHAAR NO. 7914 5889 1043) wife of Sri Gourhari Maity, by faith Hindu, Indian Citizen, by occupation Household Duties, residing at Village Andul (Purbapara), P.O. Andul Mouri, P.S. Sankrail, District Howrah, PIN 711302, hereinafter called and referred to as the party of the **SECOND PART** (which expression and term shall unless excluded by or repugnant to the subject or context be deemed to mean and include all her heirs, executors, successors, administrators and assignees) or the **SECOND PARTY**.
- **3. SRI GOURHARI MAITY** (PAN AIUPM5785A) (AADHAAR NO. 3724 3206 9633) son of Late Gunadhar Maity, by faith Hindu, Indian Citizen, by occupation Business, residing at Village -

P.x. Dutta



3605

Debasis Marity



3609

Samuezara



3610

Jan Kun Demi



3641



Sancer Ghers

District Sub-Registrar-H

29 MAY 2023

Tannay Manna 5/0: Mahadeb Manna Juzesche, Panchla, Hawsch - 711302. Service. Andul (Purbapara), P.O. - Andul - Mouri, P.S. - Sankrail, District - Howrah, PIN - 711302, hereinafter called and referred to as the party of the **THIRD PART** (which expression and term shall unless excluded by or repugnant to the subject or context be deemed to mean and include all his heirs, executors, successors, administrators and assignees) or the **THIRD PARTY**.

- 4. SRI DEBASIS MAITY (PAN ATVPM2914P) (AADHAAR NO. 2389 1552 3781) son of Sri Gourhari Maity, by faith Hindu, Indian Citizen, by occupation Business, residing at Village Andul (Purbapara), P.O. Andul Mouri, P.S. Sankrail, District Howrah, PIN 711302, hereinafter called and referred to as the party of the **FOURTH PART** (which expression and term shall unless excluded by or repugnant to the subject or context be deemed to mean and include all his heirs, executors, successors, administrators and assignees) or the **FOURTH PARTY**.
- 5. SRI SAMAR JANA (PAN AGGPJ8745H) (AADHAAR NO. 5467 6957 7168) son of Nandalal Jana, by faith Hindu, Indian Citizen, by occupation Business, residing at Village & P.O. Suvor-Ara, P.S. Panchla, District Howrah, PIN 711302, hereinafter called and referred to as the party of the FIFTH PART (which expression and term shall unless excluded by or repugnant to the subject or context be deemed to mean and include





District Suh-Registrar-II Howrah

29 MAY 2023

all his heirs, executors, successors, administrators and assignees) or the **FIFTH PARTY**.

- 6. SRI RAJKUMAR DENRIA (PAN: AGBPD9899D) (Aadhar No. 7057 7722 7297) son of Late Niranjan Denria, by faith Hindu, Indian Citizen, by occupation Business, residing at Vill. Sitaramchak, P.O. & P.S. Jatani, District Khurdah 752050, Orissa, hereinafter called and referred to as the party of the SIXTH PART (which expression and term shall unless excluded by or repugnant to the subject or context be deemed to mean and include all his heirs, executors, successors, administrators and assignees) or the SIXTH PARTY.
- 7. SRI SANKAR GHOSH (PAN AMEPG0109N) (AADHAAR NO. 6582 8714 3053) son of Late Santosh Kumar Ghosh, by faith Hindu, Indian Citizen, by occupation Business, residing at Village Andul (Purbapara), P.O. Andul Mouri, P.S. Sankrail, District Howrah, PIN 711302, hereinafter called and referred to as the party of the **SEVENTH PART** (which expression and term shall unless excluded by or repugnant to the subject or context be deemed to mean and include all his heirs, executors, successors, administrators and assignees) or the **SEVENTH PARTY.**



WHEREAS the property comprised in R.S. Khatian No. 433, R.S. Dag No. 662, within Mouza - Andul, J.L. No. 29, measuring about 31 sataks of land and another property comprised in R.S. Khatian No. 433, R.S. Dag No. 663, within Mouza - Andul, J.L. No. 29, measuring about 14 sataks of BASTU land both within Mouza - Andul, P.S. - Sankrail, District - Howrah, belonged to BIJOY KRISHNA KUNDU CHOWDHURY and others;

AND WHEREAS the aforesaid Bijay Krishna Kundu Chowdhury and others sold out the aforesaid property by virtue of a registered Deed dated 01/10/1973, to NIRMAL CHANDRA GHOSH, by virtue of a registered Deed vide book No. I, Deed No. 3639, for the year 1973;

AND WHEREAS the aforesaid Nirmal Chandra Ghosh expired on 15/08/1992, leaving behind his wife/SMT. RITA GHOSH and two daughters namely JAYATI PATRA (GHOSH) and JAYA GHOSH who mutated their names in L.R. record of rights vide L.R. Khatian No. 1155/3, 414/2, 416/1, L.R. Dag No. 742, which came from R.S. Dag No. 662 and also mutated the other properties in R.S. Dag No. 663 corresponding to HAL L.R. Khatian No. 1678, 1677, 1676 and HAL L.R. Dag No. 743;

AND WHEREAS the aforesaid (i) RITA GHOSH, wife of Late Nirmal Chandra Ghosh, and her two daughters (ii) SMT. JAYATI

P. R- Antiga

PATRA (GHOSH), wife of Sri Debojit Patra, and (iii) SMT. JAYA GHOSH, wife of Sri Niladri Ghosh, jointly sold out 4.125 sataks of BASTU land within L.R. Khatian No. 1155/3, 414/2, 416/1, L.R. Dag No. 742, Mouza - Andul, P.S. - Sankrail, District - Howrah, to SNEHASIS MAITY, son of Sri Gourhari Maity, (FIRST PARTY of this Deed) by virtue of a Registered Deed vide Book No. I, Volume No. 0503-2018, Pages - 54718 to 54746, Being No. 050302376, for the year 2018, registered at ADSR Ranihati and the said Snehasis Maity, the First party herein became the owner and occupier of the said property and mutated his name over 5 sataks of land vide L.R. Khatian No. 2845, L.R. Dag No. 742, Mouza - Andul, P.S. - Sankrail, District - Howrah, particulars of which are described in the Schedule - 'A' hereunder;

AND WHEREAS the aforesaid (i) RITA GHOSH, (ii) SMT.

JAYATI PATRA (GHOSH), (iii) SMT. JAYA GHOSH, further sold out 4.125 sataks of BASTU land within L.R. Khatian No. 1155/3, 414/2, 416/1, L.R. Dag No. 742, Mouza - Andul, P.S. - Sankrail, District - Howrah, to PADMARANI MAITY, wife of Sri Gourhari Maity, (SECOND PARTY of this Deed) by virtue of a Registered Deed dated 08/05/2018, which was duly registered before the ADSR, Ranihati, vide Book No. I, Volume No. 0503-2018, Pages - 54823 to 54851, Being No. 050302385, for the year 2018, and

P.K. Auto

after execution of the said Deed, the Second Party mutated her name over 4 sataks of land in the L.R. Record of Rights vide L.R. Khatian No. 2776, L.R. Dag No. 742, within Mouza - Andul, P.S. - Sankrail, District - Howrah, particulars of which are described in the Schedule - 'B' hereunder;

AND WHEREAS the aforesaid (i) RITA GHOSH, (ii) SMT. JAYATI PATRA (GHOSH), (iii) SMT. JAYA GHOSH, further sold out 4.125 sataks of BASTU land within L.R. Khatian No. 1155/3, 414/2, 416/1, L.R. Dag No. 742, Mouza - Andul, P.S. - Sankrail, District - Howrah, to GOURHARI MAITY, son of Late Gunadhar Maity, (THIRD PARTY of this Deed) by virtue of a Registered Deed dated 08/05/2018, which was duly registered before the ADSR, Ranihati, vide Book No. I, Volume No. 0503-2018, Pages - 54747 to 54775, Being No. 050302377, for the year 2018, and after execution of the said Deed, the Third Party mutated his name over 4 sataks of land in the L.R. Record of Rights vide L.R. Khatian No. 2777, L.R. Dag No. 742, within Mouza - Andul, P.S. - Sankrail, District - Howrah, particulars of which are described in the Schedule - 'C' hereunder;

AND WHEREAS the aforesaid (i) RITA GHOSH, (ii) SMT. JAYATI PATRA (GHOSH), (iii) SMT. JAYA GHOSH, further sold out 4.125 sataks of BASTU land within L.R. Khatian No. 1155/3,



District - Howrah, to DEBASIS MAITY, son of Sri Gourhari Maity, (FOURTH PARTY of this Deed) by virtue of a Registered Deed dated 08/05/2018, which was duly registered before the ADSR, Ranihati, vide Book No. I, Volume No. 0503-2018, Pages - 54794 to 54822, Being No. 050302382, for the year 2018, and after execution of the said Deed, the Fourth Party mutated his name over 4 sataks of land in the L.R. Record of Rights vide L.R. Khatian No. 2778, L.R. Dag No. 742, within Mouza - Andul, P.S. - Sankrail, District - Howrah, particulars of which are described in the Schedule - 'D' hereunder;

AND WHEREAS the aforesaid (i) RITA GHOSH, (ii) SMT. JAYATI PATRA (GHOSH), (iii) SMT. JAYA GHOSH, further sold out 01 cottah 10 chittaks 29 sq. ft. of BASTU land from L.R. Khatian No. 1155/3, 414/2, 416/1, L.R. Dag No. 742, and another 07 sataks of BASTU land within L.R. Khatian No. 608, 1678, 1677, 1676 within L.R. Dag No. 743, both are within Mouza - Andul, P.S. - Sankrail, District - Howrah, to SRI SAMAR JANA, son of Nandalal Jana, (FIFTH PARTY of this Deed) by virtue of a Registered Deed dated 08/08/2018, which was duly registered before the ADSR, Ranihati, vide Book No. I, Volume No. 0503-2018, Pages - 90278 to 90313, Being No. 050303860,



for the year 2018, and he mutated his name in L.R. Khatian No. 2768, L.R. Dag No. 742, 743, within Mouza - Andul, P.S. - Sankrail, District - Howrah;

AND WHEREAS the aforesaid Samar Jana after purchasing the said property, through the aforesaid Deed, he further sold out 01 cottah 01 chittak 43 sq. ft. of land from L.R. Khatian No. 2768, L.R. Dag No. 743, of Mouza - Andul, to RAJKUMAR DENRIA, being the SIXTH PARTY of this Deed, by virtue of a registered Deed vide Book No. I, Volume No. 0513-2020, Page - 150829 to 150853, Being No. 051304372 for the year 2020 registered at DSR-II, Howrah, and finally the said Samar Jana, became the owner and occupier in respect of 3 sataks of BASTU land in L.R. Dag No. 742, and another 4 sataks of BASTU land within L.R. Dag No. 743, both within L.R. Khatian No. 2768, within Mouza - Andul, P.S. - Sankrail, district - Howrah, particulars of which are described in the Schedule - 'E' hereunder;

AND WHEREAS the aforesaid (i) RITA GHOSH, (ii) SMT. JAYATI PATRA (GHOSH), (iii) SMT. JAYA GHOSH, further sold out another 2.76 sataks of BASTU land from L.R. Khatian No. 1155/3, 414/2, 416/1, L.R. Dag No. 742, within Mouza - Andul, P.S. - Sankrail, District - Howrah, along with another 08 sataks

P.K. Anthair

of BASTU land within L.R. Khatian No. 1677, 1676, 1678, 608, L.R. Dag No. 743, within Mouza - Andul, P.S. - Sankrail, District - Howrah, to SRI RAJKUMAR DENRIA, son of Late Niranjan Denria, (SIXTH PARTY of this Deed) by virtue of a Registered Deed dated 18/11/2020, vide Book No. I, Volume No. 0513-2020, Pages - 162592 to 162633, Being No. 0513304729 for the year 2020, registered at DSR - II at Howrah;

AND WHEREAS the Sixth Party/RAJKUMAR DENRIA further purchased 808 sq. ft. of BASTU land from L.R. Khatian No. 2768, L.R. Dag No. 743, of Mouza - Andul, from SAMAR JANA by virtue of a registered Deed dated 03/11/2020 in DSR - II, Howrah, vide Book No. I, Volume No. 0513-2020, Pages - 150829 to 150853, Being No. 051304372 for the year 2020 and finally the party of the sixth part/Rajkumar Denria, being the owner and occupier of two dags mutated his name in L.R. record of Rights vide L.R. Khatian No. 2864, L.R. Dag No. 742, measuring about 2 sataks and 10 sataks in L.R. Dag No. 743, Mouza - Andul, particulars of which are described in the Schedule 'F' hereunder;

AND WHEREAS the aforesaid (i) RITA GHOSH, (ii) SMT. JAYATI PATRA (GHOSH), (iii) SMT. JAYA GHOSH, further gifted 03 cottahs 43 sq. ft. of BASTU land from L.R. Khatian No.

P. K. Forta

1155/3, 414/2, 416/1, L.R. Dag No. 742, within Mouza - Andul, P.S. - Sankrail, District - Howrah, to SRI SANKAR GHOSH, son of Late Santosh Kumar Ghosh, (SEVENTH PARTY of this Deed) by virtue of a Registered Gift Deed dated 04/11/2020, vide Book No. I, Volume No. 0501-2020, Pages - 151327 to 151355, Being No. 050104167 for the year 2020, registered at DSR - I at Howrah and after registration of the said Deed, the party of the 7th part became the owner and occupier of the said property and mutated his name vide L.R. Khatian No. 2884, measuring about 5 sataks within L.R. Dag No. 742, particulars of which are described in the Schedule - 'G' hereunder;

AND WHEREAS the properties mentioned in the schedule - A, B, C, D, E, F, G i.e. the properties of all the above named parties, are contiguous and adjacent to each other and so for the better enjoyment of the said properties, the parties considered it to be urgent and necessary to have an appropriate wayout in respect of that property, so that the said properties could be used smoothly and properly as a single holding/Dag and accordingly had applied before the B.L.&L.R.O. Sankrail, for amalgamation of all the same and in respect of the said mutated single Dag, a sanctioned building plan would be obtained from Howrah Zilla Parishad and accordingly by way of mutual discussion and settlement amongst them,

P. X. Duttage

the parties have jointly decided to execute this Deed of Amalgamation amongst them, in connection with the Schedule-A,B,C,D,E,F & G properties, under the following terms and conditions:-

- 1. That on and from this day the Schedules A, B, C, D, E, F & G properties shall be conjointly held and considered as being the 'Amalgamated Property', being described in Schedule -'H' hereinbelow, will stand as 41 sataks in respect of L.R. Dag Nos. 742 and 743 of Mouza- Andul, J.L. No. 29, P.S. Sankrail, District- Howrah.
- 2. That by virtue of this Deed of Amalgamation the parties have right to incorporate their names into the amalgamated Dags by way of mutation, amalgamation before B.L. & L.R.O. Sankrail and/or D.L. & L.R.O. Howrah, and the L.R. Dag Nos. 742, 743 of Mouza- Andul, particulars of which are described in the Schedule A, B, C, D, E, F & G hereunder are to be amalgamated into a single Dag and the declarants of this Deed shall be the joint owners and occupies of the Amalgamated property, and the same shall be considered as 'joint property' for all the declarants herein.
- 3. That after mutation and amalgamation of the property of the aforesaid parties herein before the Howrah Zilla Parishad (Andul Gram Panchyet) all the parties have/shall have right to obtain

P.K. Dutta

- sanctioned building PLAN in respect of the amalgamated property which is fully described in Schedule H herein below.
- 4. That after amalgamation of the Schedule-A, B, C, D, E, F & G i.e. L.R. Dag Nos. 742, 743 within Mouza- Andul, J.L. No. 29, P.S. Sankrail, District- Howrah, the parties shall not claim for any Partition or Division in respect of the amalgamated Dag i.e. Schedule H property.
- 5. That after amalgamation of the aforesaid two Dags (i.e. Schedule-A,B,C,D, E, F & G in Dag Nos. 742, 743 herein) the parties shall be considered as joint owners in respect of the amalgamated Dags (as per schedule H hereunder).
- 6. That the parties shall have right to make construction on the amalgamated Dag by obtaining sanctioned PLAN from the Howrah Zilla Parishad (Andul Gram Panchyet) and all the parties are amalgamating their properties in between themselves.
- 7. That the respective shares of the parties over the constructed area will remain same in accordance with their shares of respective of land on the same.
- 8. That the right, title interest of the parties shall remain joint in respect of the amalgamated Dag / unit and the legal heirs of the declarants will inherit the same right, title, interest of the amalgamated property accordingly.



- :: SCHEDULE - 'A' ::-

(PROPERTY OF THE FIRST PARTY)

ALL THAT piece and parcel of 5 sataks of BASTU land within L.R. Khatian No. 2845, L.R. Dag No. 742, comprised within Mouza - Andul, J.L. No. - 29, P.S. - Sankrail, District - Howrah which is being butted and bounded as follows:

IN THE NORTH: 40'-0" wide Andul Road;

IN THE SOUTH: Part of Dag No. 742;

IN THE EAST: Common Passage;

IN THE WEST: Rest property of L.R. Dag Nos. 742 & 743;

-:: SCHEDULE - 'B' ::-

(PROPERTY OF THE SECOND PARTY)

ALL THAT piece and parcel of 4 sataks of BASTU land within L.R. Khatian No. 2776, L.R. Dag No. 742, comprised within Mouza - Andul, J.L. No. - 29, P.S. - Sankrail, District - Howrah which is being butted and bounded as follows:-

IN THE NORTH: 40'-0" wide Andul Road;

IN THE SOUTH: Part of Dag No. 742;

IN THE EAST : Common Passage;

IN THE WEST: Rest properties of L.R. Dag Nos. 742, 743;



-:: SCHEDULE - 'C' ::-

(PROPERTY OF THE THIRD PARTY)

<u>ALL THAT</u> piece and parcel of 4 sataks of BASTU land within L.R. Khatian No. 2777, L.R. Dag No. 742, comprised within Mouza - Andul, J.L. No. - 29, P.S. - Sankrail, District - Howrah which is being butted and bounded as follows:

IN THE NORTH: 40'-0" wide Andul Road;

IN THE SOUTH: Part of Dag No. 742;

IN THE EAST : Common Passage;

IN THE WEST: Rest property of L.R. Dag Nos. 742 & 743;

-:: SCHEDULE - 'D' ::-

(PROPERTY OF THE FOURTH PARTY)

ALL THAT piece and parcel of 4 sataks of BASTU land within L.R. Khatian No. 2778, L.R. Dag No. 742, comprised within Mouza - Andul, J.L. No. - 29, P.S. - Sankrail, District - Howrah which is being butted and bounded as follows:

IN THE NORTH: 40'-0" wide Andul Road;

IN THE SOUTH: Part of Dag No. 742;

IN THE EAST: Common Passage;

IN THE WEST: Rest property of L.R. Dag Nos. 742 & 743;



-:: SCHEDULE - 'E' ::-

(PROPERTY OF THE FIFTH PARTY)

ALL THAT piece and parcel of 3 sataks of BASTU land in L.R. Dag No. 742, and another 4 sataks of BASTU land within L.R. Dag No. 743, both within L.R. Khatian No. 2768, within Mouza - Andul, J.L. No. 29, P.S. - Sankrail, District - Howrah, which is being butted and bounded as follows:

IN THE NORTH: Property of Paresh Ghosh;

IN THE SOUTH: Property of Harihar Saha;

IN THE EAST: Rest property of L.R. Dag No. 743;

IN THE WEST : Dag No. 663 (Part);

-:: SCHEDULE - 'F' ::-

(PROPERTY OF THE SIXTH PARTY)

ALL THAT piece and parcel of 2 sataks of BASTU land within L.R. Khatian No. 2864, L.R. Dag No. 742, and another 10 sataks of BASTU land within L.R. Dag No. 743, of Mouza - Andul, J.L. No. 29, P.S. - Sankrail, District - Howrah, which is being butted and bounded as follows:-

IN THE NORTH: Dag No. 743 (Part);

IN THE SOUTH: Dag No. 743 (Part);

P.x. outla

IN THE EAST : Dag No. 742 (Part);

IN THE WEST : Dag No. 743 (Part);

-:: SCHEDULE - 'G' ::-

(PROPERTY OF THE SEVENTH PARTY)

ALL THAT piece and parcel of 5 sataks of BASTU land within L.R. Khatian No. 2884, L.R. Dag No. 742, within Mouza - Andul, J.L. No. 29, P.S. - Sankrail, District - Howrah, which is being butted and bounded as follows:-

IN THE NORTH: Part of Gourhari Maity & others' purchased property;

IN THE SOUTH: Purchased property of Subrata Das;

IN THE EAST: 10'-0" wide pucca common passage;

IN THE WEST: Rest property in L.R. dag No. 742, 743;

-:: SCHEDULE - 'H' ::-

(AMALGAMATED PROPERTY)

ALL THAT piece and parcel of 5 sataks of BASTU land within L.R. Khatian No. 2845, L.R. Dag No. 742 and 4 sataks of BASTU land within L.R. Khatian No. 2776, L.R. Dag No. 742 and 4 sataks of BASTU land within L.R. Khatian No. 2777, L.R.



Dag No. 742 and 4 sataks of BASTU land within L.R. Khatian No. 2778, L.R. Dag No. 742 and 3 sataks of BASTU land in L.R. Dag No. 742, L.R. Khatian No. 2768, and another 4 sataks of BASTU land within L.R. Dag No. 743, L.R. Khatian No. 276 and 2 sataks of BASTU land within L.R. Khatian No. 2864, L.R. Dag No. 742, and another 10 sataks of BASTU land within L.R. Khatian No. 2864, L.R. Dag No. 743 and 5 sataks of BASTU land within L.R. Khatian No. 2884, L.R. Dag No. 742, in seven L.R. Khatians vide nos. 2845, 2776, 2777, 2778, 2768, 2864, 2884 and two L.R. Dags vide nos. 742, 743, in total measuring about 41 sataks of BASTU land within Mouza - Andul, J.L. No. 29, P.S. - Sankrail, District - Howrah, which is clearly shown in Rough Sketch Map in RED border and the said Sketch Map is made a Part and Parcel of this schedule, which is being butted and bounded as follows :-

IN THE NORTH: 40'-0" wide Andul Road;

IN THE SOUTH: Property of Harihar Saha and Subrata Das;

IN THE EAST: 10'-0" wide pucca common passage;

IN THE WEST: Rest property of L.R. Dag No. 743;



IN WITNESS WHEREOF the parties have herein to set and subscribed their respective hands and seals voluntarily and willingly, knowing fully well of the contents hereinabove, on the day, month and year mentioned at first hereinabove.

SIGNED, SEALED & DELIVERED

In the presence of:

WITNESSES:

1. Tannoy Manne Judersha, Ponchla, Honorh - 711302.

2. Sanjukta Das. WII-Caobindapus. P.S. - Jangupana. Distr-Hoogals.

3. Smth Nandi 87/1, Abinard Benerjae Lane, Hollow.

Drafted by me and prepared in my office.

Pankaj Kumar Dutta

Advocate Advocate

Howrah Judges' Court

Registration No. WB - 679/1991

Computerized by me:

SIGNATURE OF THE FIRST PARTY

N MAIN MISTO

SIGNATURE OF THE SECOND PARTY

-gan Du Ming

SIGNATURE OF THE THIRD PARTY

SIGNATURE OF THE FOURTH PARTY

Samor zara

SIGNATURE OF THE FIFTH PARTY

Joseph Mun Deemi

SIGNATURE OF THE SIXTH PARTY

Sameer Glash

SIGNATURE OF THE SEVENTH PARTY


SHOWING THE PLAN OF DEED OF AMALGAMATION CUM DECLARATION OF TWO PLOTS SITUATED AT MOUZA- ANDUL, J.L. NO.- 29, L.R. DAG NOS.- 742,743 L.R. KHATIAN NOS.- 2768,2776,2777,2778,2845,2864,2884 P.S. SANKRAIL, WITH IN THE



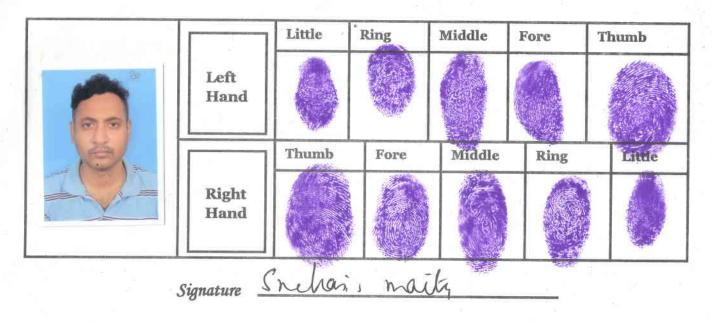
AREA OF ANDUL GRAM PANCHAYET, DIST.- HOWRAH, PIN-711302 AS FOLLOWS:-

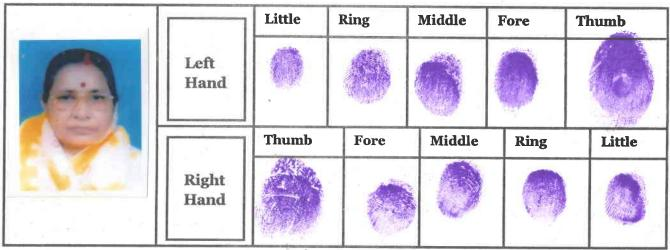
SCALE- 1"=32'-0"

SL. NO.	NAME OF THE OWNER	L.R. KHATIAN NO.	L.R. DAG NO.	AREA OF LAND
01.	SRI SAMAR JANA	2769	742	3 SATAK
01.	SKI SAWAK JANA	2768	743	4 SATAK
02.	SMT. PADMARANI MAITY	2776	742	4 SATAK
03.	SRI GOURHARI MAITY	2777	742	4 SATAK
04.	SRI DEBASIS MAITY	2778	742	4 SATAK
05.	SRI SNEHASIS MAITY	2845	742	5 SATAK
06.	SRI RAJKUMAR DENRIA	2064	742	2 SATAK
06.	SKI KAJKUMAK DENKIA	2864	743	10 SATAK
07.	SRI SANKAR GHOSH	2884	742	5 SATAK
		TOTAL AMALGAMA	ATED AREA OF LAND -	41 SATAK



FORM FOR TEN FINGER IMPRESSION



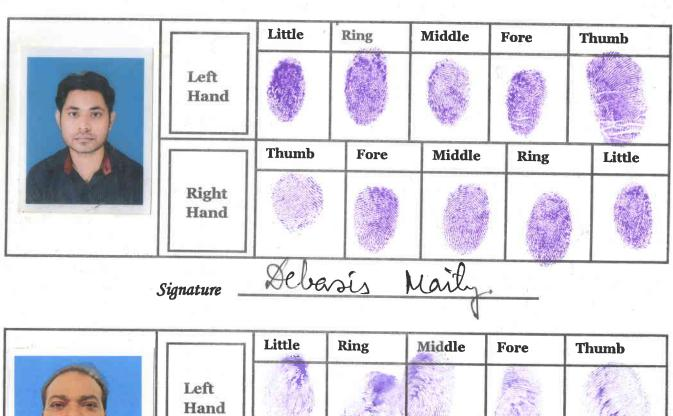


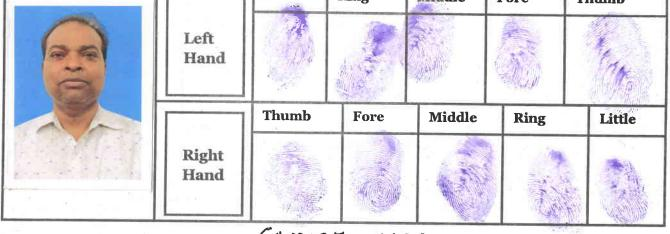
Signature DINAPORT NIZES

		Little	Ring	Middle	Fore	Thumb 🏄
	Left Hand					
(46)		Thumb	Fore	Middle	Ring	Little
	Right Hand					

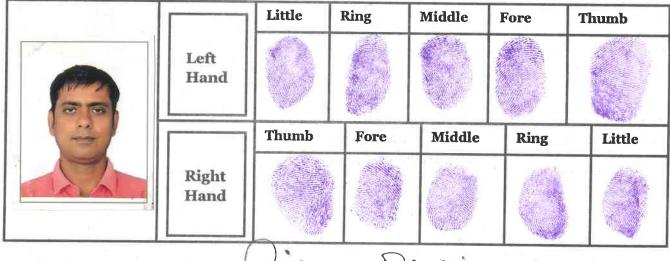
Signature Gan An Mu

FORM FOR TEN FINGER IMPRESSION





Signature _____Samor java_



Signature Signature Dem

FORM FOR TEN FINGER IMPRESSION

		Little	Ring	Middle	Fore	Thumb
56	Left Hand					
		Thumb	Fore	Middle	Ring	Little
	Right Hand					

		Little	Ring	Middle	Fore	Thumb
Photo	Left Hand		9		g.	
		Thumb	Fore	Middle	Ring	Little
	Right Hand					

Signature _____

		Little	Ring	Middle	Fore	Thumb
Photo	Left Hand			× ×		
		Thumb	Fore	Middle	Ring	Little
	Right Hand					

Signature	
-	



Government of West Bengal

Department of Finance (Revenue) , Directorate of Registration and Stamp Revenue OFFICE OF THE D.S.R. - II HOWRAH, District Name :Howrah Signature / LTI Sheet of Query No/Year 05132001211467/2023

I. Signature of the Person(s) admitting the Execution at Private Residence

SI No.	Name of the Executant	Category	Photo	Finger Print	Signature with date
1	Mr Snehasis Maity Village:- Andul Purbapara, P.O:- Andul Mouri, P.S:-Sankrail, District:-Howrah, West Bengal, India, PIN:- 711302	Seller			Shekariif naity eylos/2.23
SI No.	Name of the Executant	Category	Photo	Finger Print	Signature with
2	Smt Padmarani Maity Village:- Andul Purbapara, P.O:- Andul Mouri, P.S:-Sankrail, District:-Howrah, West Bengal, India, PIN:- 711302	Seller			20/0/4/0/126
SI No.	Name of the Executant	Category	Photo	Finger Print	Signature with date
3	Mr Gourhari Maity Village:- Andul Purbapara, P.O:- Andul Mouri, P.S:-Sankrail, District:-Howrah, West Bengal, India, PIN:- 711302	Seller			gen now

I. Signature of the Person(s) admitting the Execution at Private Residence.

SI No.	Name of the Executant	Category	Photo	Finger Print	Signature with date
4	Mr Debasis Maity Village:- Andul Purbapara, P.O:- Andul Mouri, P.S:-Sankrail, District:-Howrah, West Bengal, India, PIN:- 711302	Seller			Selversi Marky 29:5:28
SI No.	Name of the Executant	Category		Finger Print	Signature with date
5	Mr Samar Jana Village:- Suvorara, P.O:- Suvorara, P.S:-Panchla, District:-Howrah, West Bengal, India, PIN:- 711302	Buyer			some
SI No.	Name of the Executant	Category		Finger Print	Signature with date
6	Mr Rajkumar Denria Village:- Sitaramchak, P.O:- Jatani, P.S:-JATNI, District:-Khordha, Orissa, India, PIN:- 752050	Buyer			man Sind
SI No.	Name of the Executant	Category		Finger Print	Signature with date
7	Mr Sankar Ghosh Village:- Andul Purbapara, P.O:- Andul Mouri, P.S:-Sankrail, District:-Howrah, West Bengal, India, PIN:- 711302	Buyer			Semeon 9 hrs. 23.

SI No.	Name and Address of identifier	Identifier of	Photo	Finger Print	Signature with date
1	Mr Tanmoy Manna Son of Mr Mahadeb Manna Jujarsaha, City:-, P.O:- Jujarsaha, P.S:-Panchla, District:-Howrah, West Bengal, India, PIN:- 711302	Mr Snehasis Maity, Smt Padmarani Maity, Mr Gourhari Maity, Mr Debasis Maity, Mr Samar Jana, Mr Rajkumar Denria, Mr Sankar Ghosh			Tanmey Moure

(Panchali Munshi)

DISTRICT SUBREGISTRAR

OFFICE OF THE D.S.R. II HOWRAH
Howrah, West Bengal



Govt. of West Bengal Directorate of Registration & Stamp Revenue GRIPS eChallan





JAN ST.	
GRN	POTONIO
CITY A	JUMAIIS

GRN: GRN Date: BRN:

GRIPS Payment ID:

Payment Status:

192023240054108051

15/05/2023 16:09:15

150520232005410804

CKW9199592

Successful

Payment Mode:

Bank/Gateway:

BRN Date:

Payment Init. Date:

Payment Ref. No:

Online Payment

State Bank of India

15/05/2023 16:10:35

15/05/2023 16:09:15 2001211467/5/2023

[Query No/*/Query Year]

Depositor Details

Depositor's Name:

SAMAR JANA AND OTHERS

Address:

SUVORARA, PANCHLA, HOWRAH, West Bengal, 711302

Mobile: Contact No: 9831080856 9748799284

Depositor Status:

Buyer/Claimants

Query No:

2001211467

Applicant's Name:

Mr Pankaj Kumar Datta

Address:

Remarks:

D.S.R. - II HOWRAH

Office Name:

D.S.R. - II HOWRAH

Identification No:

2001211467/5/2023

Merger/Demerger, Amalgamation (Other than company amalgamation)

Payment No 5

Period From (dd/mm/yyyy):

15/05/2023

Period To (dd/mm/yyyy):

15/05/2023

Payment Details

Sl. No.	Payment Ref No	Head of A/C Description	Head of A/C	Amount (₹)
1	2001211467/5/2023	Property Registration- Stamp duty	0030-02-103-003-02	71588
2	2001211467/5/2023	Property Registration-Registration Fees	0030-03-104-001-16	153182

Total

224770

IN WORDS:

TWO LAKH TWENTY FOUR THOUSAND SEVEN HUNDRED SEVENTY ONLY.

Major Information of the Deed

Deed No:	I-0513-04619/2023	Date of Registration	31/05/2023		
Query No / Year	0513-2001211467/2023	Office where deed is r	egistered		
Query Date 12/05/2023 10:16:17 PM		D.S.R II HOWRAH, District: Howrah			
Applicant Name, Address & Other Details	Pankaj Kumar Datta Howrah Court,Thana : Howrah, Distr No. : 9748799284, Status :Advocate	District : Howrah, WEST BENGAL, PIN - 711101, Mobile cate			
Transaction		Additional Transaction			
[1301] Merger/Demerger, A	malgamation (Other than company	[4305] Other than Immo Declaration [No of Declaration]	vable Property, aration : 2]		
Set Forth value		Market Value			
Rs. 4,45,000/-		Rs. 1,53,13,573/-			
Stampduty Paid(SD)		Registration Fee Paid			
Rs. 76,588/- (Article:23)		Rs. 1,53,182/- (Article:A(1), E)			
Remarks					

Land Details:

District: Howrah, P.S:- Sankrail, Gram Panchayat: ANDUL, Mouza: Andul, Jl No: 29, Pin Code: 711302

Sch No		Khatian Number	Land Proposed	Use	Area of Land		Market Value (In Rs.)	Other Details
	LR-742 (RS :-)	LR-2845	Bastu	Bastu	5 Dec	1,00,000/-	18,67,509/-	Width of Approach Road: 40 Ft., Adjacent to Metal Road,
L2	LR-742 (RS :-)	LR-2776	Bastu	Bastu	4 Dec	50,000/-	14,94,007/-	Width of Approach Road: 40 Ft., Adjacent to Metal Road,
L3	LR-742 (RS :-)	LR-2777	Bastu	Bastu	4 Dec	50,000/-	14,94,007/-	Width of Approach Road: 40 Ft., Adjacent to Metal Road,
L4	LR-742 (RS :-)	LR-2778	Bastu	Bastu	4 Dec	50,000/-	14,94,007/-	Width of Approach Road: 40 Ft., Adjacent to Metal Road,
L5	LR-742 (RS :-)	LR-2768	Bastu	Bastu	3 Dec	20,000/-	11,20,505/-	Property is on Road Adjacent to Metal Road,
L6	LR-743 (RS :-)	LR-2768	Bastu	Bastu	4 Dec	20,000/-	14,94,007/-	Property is on Road Adjacent to Metal Road,
L7	LR-742 (RS :-)	LR-2864	Bastu	Bastu	2 Dec	5,000/-	7,47,004/-	Property is on Road Adjacent to Metal Road,
L8	LR-743 (RS :-)	LR-2864	Bastu	Bastu	10 Dec	1,00,000/-	37,35,018/-	Property is on Road Adjacent to Metal Road,

L9	LR-742 (RS LR-2	2884	Bastu	Bastu		5 Dec	50,000/-		Width of Approach Road: 10 Ft., Adjacent to Metal Road,
	Te	OTAL:			e, */	41Dec	4,45,000 /-	153,13,573 /-	1 2
	Grand Tot	tal:				41Dec	4,45,000 /-	153,13,573 /-	

Seller Details:

SI No	Name, Address, Photo, Finger print and Signature
1	Mr Snehasis Maity (Presentant) Son of Mr Gourhari Maiti Village:- Andul Purbapara, P.O:- Andul Mouri, P.S:-Sankrail, District:-Howrah, West Bengal, India, PIN:- 711302 Sex: Male, By Caste: Hindu, Occupation: Business, Citizen of: India, PAN No.:: ATxxxxxx5N, Aadhaar No: 90xxxxxxxx3721, Status: Individual, Executed by: Self, Date of Execution: 15/05/2023, Admitted by: Self, Date of Admission: 29/05/2023, Place: Pvt. Residence, Executed by: Self, Date of Admission: 29/05/2023, Place: Pvt. Residence
2	Smt Padmarani Maity Wife of Mr Gourhari Maity Village:- Andul Purbapara, P.O:- Andul Mouri, P.S:-Sankrail, District:-Howrah, West Bengal, India, PIN:- 711302 Sex: Female, By Caste: Hindu, Occupation: House wife, Citizen of: India, PAN No.:: Alxxxxx3G, Aadhaar No: 79xxxxxxxx1043, Status: Individual, Executed by: Self, Date of Execution: 15/05/2023 , Admitted by: Self, Date of Admission: 29/05/2023, Place: Pvt. Residence Execution: 15/05/2023 , Admitted by: Self, Date of Admission: 29/05/2023, Place: Pvt. Residence
3	Mr Gourhari Maity Son of Late Gunadhar Maity Village:- Andul Purbapara, P.O:- Andul Mouri, P.S:-Sankrail, District:-Howrah, West Bengal, India, PIN:- 711302 Sex: Male, By Caste: Hindu, Occupation: Business, Citizen of: India, PAN No.:: Alxxxxxx5A, Aadhaar No: 37xxxxxxxx9633, Status:Individual, Executed by: Self, Date of Execution: 15/05/2023, Admitted by: Self, Date of Admission: 29/05/2023, Place: Pvt. Residence Admitted by: Self, Date of Admission: 29/05/2023, Place: Pvt. Residence
4	Mr Debasis Maity Son of Mr Gourhari Maity Village:- Andul Purbapara, P.O:- Andul Mouri, P.S:-Sankrail, District:-Howrah, West Bengal, India, PIN:- 711302 Sex: Male, By Caste: Hindu, Occupation: Business, Citizen of: India, PAN No.:: ATxxxxxx4P, Aadhaar No: 23xxxxxxxx3781, Status:Individual, Executed by: Self, Date of Execution: 15/05/2023 , Admitted by: Self, Date of Admission: 29/05/2023, Place: Pvt. Residence Execution: 15/05/2023 , Admitted by: Self, Date of Admission: 29/05/2023, Place: Pvt. Residence

Buyer Details :

SI No	Name,Address,Photo,Finger print and Signature
	Mr Samar Jana Son of Mr Nandalal Jana Village:- Suvorara, P.O:- Suvorara, P.S:-Panchla, District:-Howrah, West Bengal, India, PIN:- 711302 Sex: Male, By Caste: Hindu, Occupation: Business, Citizen of: India, PAN No.:: AGxxxxxx5H, Aadhaar No: 54xxxxxxxx7168, Status: Individual, Executed by: Self, Date of Execution: 15/05/2023 . Admitted by: Self, Date of Admission: 29/05/2023, Place: Pvt. Residence

- Mr Rajkumar Denria
 Son of Late Niranjan Denria Village:- Sitaramchak, P.O:- Jatani, P.S:-JATNI, District:-Khordha, Orissa, India, PIN:-752050 Sex: Male, By Caste: Hindu, Occupation: Business, Citizen of: India, PAN No.:: AGxxxxxxx9D, Aadhaar No: 70xxxxxxxx7297, Status:Individual, Executed by: Self, Date of Execution: 15/05/2023, Admitted by: Self, Date of Admission: 29/05/2023, Place: Pvt. Residence
- 3 Mr Sankar Ghosh
 Son of Late Santosh Ghosh Village:- Andul Purbapara, P.O:- Andul Mouri, P.S:-Sankrail, District:-Howrah, West
 Bengal, India, PIN:- 711302 Sex: Male, By Caste: Hindu, Occupation: Business, Citizen of: India, PAN No.::
 AMxxxxxx9N, Aadhaar No: 65xxxxxxxxx3053, Status:Individual, Executed by: Self, Date of Execution: 15/05/2023
 , Admitted by: Self, Date of Admission: 29/05/2023, Place: Pvt. Residence

Identifier Details:

Name	Photo	Finger Print	Signature
Mr Tanmoy Manna Son of Mr Mahadeb Manna Jujarsaha, City:- , P.O:- Jujarsaha, P.S:- Panchla, District:-Howrah, West Bengal, India, PIN:- 711302			

Identifier Of Mr Snehasis Maity, Smt Padmarani Maity, Mr Gourhari Maity, Mr Debasis Maity, Mr Samar Jana, Mr Rajkumar Denria, Mr Sankar Ghosh

CI No	From	To. with area (Name-Area)	
31.110			
1	Mr Snehasis Maity	Mr Samar Jana-0.416667 Dec,Mr Rajkumar Denria-0.416667 Dec,Mr Sankar Ghosh-0.416667 Dec	
2	Smt Padmarani Maity	Mr Samar Jana-0.416667 Dec,Mr Rajkumar Denria-0.416667 Dec,Mr Sankar Ghosh-0.416667 Dec	
3	Mr Gourhari Maity	Mr Samar Jana-0.416667 Dec,Mr Rajkumar Denria-0.416667 Dec,Mr Sankar Ghosh-0.416667 Dec	
4	Mr Debasis Maity	Mr Samar Jana-0.416667 Dec,Mr Rajkumar Denria-0.416667 Dec,Mr Sankar Ghosh-0.416667 Dec	
Trans	fer of property for L2		
SI.No	From	To. with area (Name-Area)	
1	Mr Snehasis Maity	Mr Samar Jana-0.333333 Dec,Mr Rajkumar Denria-0.333333 Dec,Mr Sankar Ghosh-0.333333 Dec	
2	Smt Padmarani Maity	Mr Samar Jana-0.333333 Dec,Mr Rajkumar Denria-0.333333 Dec,Mr Sankar Ghosh-0.333333 Dec	
3	Mr Gourhari Maity	Mr Samar Jana-0.333333 Dec,Mr Rajkumar Denria-0.333333 Dec,Mr Sankar Ghosh-0.333333 Dec	
4	Mr Debasis Maity	Mr Samar Jana-0.333333 Dec,Mr Rajkumar Denria-0.333333 Dec,Mr Sankar Ghosh-0.333333 Dec	
Trans	fer of property for L3		
SI.No	From	To. with area (Name-Area)	
1	Mr Snehasis Maity	Mr Samar Jana-0.333333 Dec,Mr Rajkumar Denria-0.333333 Dec,Mr Sankar Ghosh-0.333333 Dec	
2	Smt Padmarani Maity	Mr Samar Jana-0.333333 Dec,Mr Rajkumar Denria-0.333333 Dec,Mr Sankar Ghosh-0.333333 Dec	
3	Mr Gourhari Maity	Mr Samar Jana-0.333333 Dec,Mr Rajkumar Denria-0.333333 Dec,Mr Sankar Ghosh-0.333333 Dec	
4	Mr Debasis Maity	Mr Samar Jana-0.333333 Dec,Mr Rajkumar Denria-0.333333 Dec,Mr Sankar Ghosh-0.333333 Dec	

	fer of property for L4	To with area (Namo Area)			
	From	To. with area (Name-Area)			
1	Mr Snehasis Maity	Mr Samar Jana-0.333333 Dec,Mr Rajkumar Denria-0.333333 Dec,Mr Sankar Ghosh-0.333333 Dec			
2	Smt Padmarani Maity	Mr Samar Jana-0.333333 Dec,Mr Rajkumar Denria-0.333333 Dec,Mr Sankar Ghosh-0.333333 Dec			
3	Mr Gourhari Maity	Mr Samar Jana-0.333333 Dec,Mr Rajkumar Denria-0.333333 Dec,Mr Sankar Ghosh-0.333333 Dec			
4	Mr Debasis Maity	Mr Samar Jana-0.333333 Dec,Mr Rajkumar Denria-0.333333 Dec,Mr Sankar Ghosh-0.333333 Dec			
Trans	fer of property for L5				
	From	To. with area (Name-Area)			
1	Mr Snehasis Maity	Mr Samar Jana-0.25 Dec,Mr Rajkumar Denria-0.25 Dec,Mr Sankar Ghosh-0.25 Dec			
	Smt Padmarani Maity	Mr Samar Jana-0.25 Dec,Mr Rajkumar Denria-0.25 Dec,Mr Sankar Ghosh-0.25 Dec			
2	Mr Gourhari Maity	Mr Samar Jana-0.25 Dec,Mr Rajkumar Denria-0.25 Dec,Mr Sankar Ghosh-0.25 Dec			
3		Mr Samar Jana-0.25 Dec,Mr Rajkumar Denria-0.25 Dec,Mr Sankar Ghosh-0.25 Dec			
4	Mr Debasis Maity	IVII Samai Jana-0.25 Dec,ivii Aajkumai Denna-0.25 Dec,ivii Gankai Ghosh 6.25 Bec			
	fer of property for L6				
SI.No	From	To. with area (Name-Area)			
1	Mr Snehasis Maity	Mr Samar Jana-0.333333 Dec,Mr Rajkumar Denria-0.333333 Dec,Mr Sankar Ghosh-0.333333 Dec			
2	Smt Padmarani Maity	Mr Samar Jana-0.333333 Dec,Mr Rajkumar Denria-0.333333 Dec,Mr Sankar Ghosh-0.333333 Dec			
3	Mr Gourhari Maity	Mr Samar Jana-0.333333 Dec,Mr Rajkumar Denria-0.333333 Dec,Mr Sankar Ghosh-0.333333 Dec			
4	Mr Debasis Maity	Mr Samar Jana-0.333333 Dec,Mr Rajkumar Denria-0.333333 Dec,Mr Sankar Ghosh-0.333333 Dec			
Trans	fer of property for L7				
SI.No		To. with area (Name-Area)			
1	Mr Snehasis Maity	Mr Samar Jana-0.166667 Dec,Mr Rajkumar Denria-0.166667 Dec,Mr Sankar Ghosh-0.166667 Dec			
2	Smt Padmarani Maity	Mr Samar Jana-0.166667 Dec,Mr Rajkumar Denria-0.166667 Dec,Mr Sankar Ghosh-0.166667 Dec			
3	Mr Gourhari Maity	Mr Samar Jana-0.166667 Dec,Mr Rajkumar Denria-0.166667 Dec,Mr Sankar Ghosh-0.166667 Dec			
4	Mr Debasis Maity	Mr Samar Jana-0.166667 Dec,Mr Rajkumar Denria-0.166667 Dec,Mr Sankar Ghosh-0.166667 Dec			
Trans	fer of property for L8				
	From	To. with area (Name-Area)			
1	Mr Snehasis Maity	Mr Samar Jana-0.833333 Dec,Mr Rajkumar Denria-0.833333 Dec,Mr Sankar Ghosh-0.833333 Dec			
2	Smt Padmarani Maity	Mr Samar Jana-0.833333 Dec,Mr Rajkumar Denria-0.833333 Dec,Mr Sankar Ghosh-0.833333 Dec			
3	Mr Gourhari Maity	Mr Samar Jana-0.833333 Dec,Mr Rajkumar Denria-0.833333 Dec,Mr Sankar Ghosh-0.833333 Dec			
4	Mr Debasis Maity	Mr Samar Jana-0.833333 Dec,Mr Rajkumar Denria-0.833333 Dec,Mr Sankar Ghosh-0.833333 Dec			
Trans	fer of property for L9				
	From	To. with area (Name-Area)			
OI.IVO	FIOIII	Mr Samar Jana-0.416667 Dec,Mr Rajkumar Denria-0.416667 Dec,Mr Sankar			

2	Smt Padmarani Maity	Mr Samar Jana-0.416667 Dec,Mr Rajkumar Denria-0.416667 Dec,Mr Sankar Ghosh-0.416667 Dec
3	Mr Gourhari Maity	Mr Samar Jana-0.416667 Dec,Mr Rajkumar Denria-0.416667 Dec,Mr Sankar Ghosh-0.416667 Dec
4	Mr Debasis Maity	Mr Samar Jana-0.416667 Dec,Mr Rajkumar Denria-0.416667 Dec,Mr Sankar Ghosh-0.416667 Dec

Land Details as per Land Record

District: Howrah, P.S:- Sankrail, Gram Panchayat: ANDUL, Mouza: Andul, Jl No: 29, Pin Code: 711302

Sch No	Plot & Khatian Number	Details Of Land	Owner name in English as selected by Applicant
L1	LR Plot No:- 742, LR Khatian No:- 2845	Owner:স্নেহাশীষ মাইভি, Gurdian:গৌরহরী মাইভি, Address:সাং আন্দুল পূর্বপাড়া পোঃ আন্দুল সাঁকরাইল, Classification:পুকুর, Area:0.05000000 Acre,	Mr Snehasis Maity
L2	LR Plot No:- 742, LR Khatian No:- 2776	Owner:পদ্মরানী মাইভি, Gurdian:গৌড়হরী , Address:আন্দুল্,সাঁকরাইল,হাওড়া Classification:পুকুর, Area:0.04000000 Acre,	Smt Padmarani Maity
L3	LR Plot No:- 742, LR Khatian No:- 2777	Owner:গৌরহরী মাইভি, Gurdian:গুলধর , Address:আন্দুল,সাঁকরাইল,হাওড়া , Classification:পুকুর, Area:0.04000000 Acre,	Mr Gourhari Maity
L4	LR Plot No:- 742, LR Khatian No:- 2778	Owner:দেবাশিষ মাইভি, Gurdian:গৌরহরী , Address:আন্দুল,সাঁকরাইল,হাওড়া , Classification:পুকুর, Area:0.04000000 Acre,	Mr Debasis Maity
L5	LR Plot No:- 742, LR Khatian No:- 2768	Owner:সমর জানা , Gurdian:নন্দলাল জানা, Address:শুভরআড়া,পাঁচলা,হাওড়া , Classification:পুকুর, Area:0.03000000 Acre,	Seller is not the recorded Owner as per Applicant.
L6	LR Plot No:- 743, LR Khatian No:- 2768	Owner:সমর জানা , Gurdian:নন্দ্লাল জানা, Address:শুভরআড়া,পাঁচলা,যওড়া , Classification:ডাঙ্গা, Area:0.04000000 Acre,	Seller is not the recorded Owner as per Applicant.
L7	LR Plot No:- 742, LR Khatian No:- 2864	Owner:রাজকুমার দেড়িয়া, Gurdian:নিরঞ্জন , Address:উড়িয্যা ৭৫২০৫০ , Classification:পুকুর, Area:0.02000000 Acre,	Seller is not the recorded Owner as per Applicant.
L8	LR Plot No:- 743, LR Khatian No:- 2864	Owner:রাজকুমার দেড়িয়া, Gurdian:নিরঞ্জন , Address:উড়িয্যা ৭৫২০৫০ , Classification:ডাঙ্গা, Area:0.10000000 Acre,	Seller is not the recorded Owner as per Applicant.

L9 LR Plot No:- 742, LR Khatian No:- 2884 Owner:শঙ্কর ঘোষ, Gurdian:সন্তোষ , Address:আন্দুল,হাওড়া , Classification:পুকুর, Area:0.050000000 Acre,

Endorsement For Deed Number: I - 051304619 / 2023

On 15-05-2023

Certificate of Market Value(WB PUVI rules of 2001).

Certified that the market value of this property which is the subject matter of the deed has been assessed at Rs 1.53.13.573/-

Sandade Munch

Panchali Munshi
DISTRICT SUB-REGISTRAR
OFFICE OF THE D.S.R. - II HOWRAH

Howrah, West Bengal

On 29-05-2023

Presentation(Under Section 52 & Rule 22A(3) 46(1), W.B. Registration Rules, 1962)

Presented for registration at 17:40 hrs on 29-05-2023, at the Private residence by Mr Snehasis Maity, one of the Executants.

Admission of Execution (Under Section 58, W.B. Registration Rules, 1962)

Execution is admitted on 29/05/2023 by 1. Mr Snehasis Maity, Son of Mr Gourhari Maiti, P.O: Andul Mouri, Thana: Sankrail, Howrah, WEST BENGAL, India, PIN - 711302, by caste Hindu, by Profession Business, 2. Smt Padmarani Maity, Wife of Mr Gourhari Maity, P.O: Andul Mouri, Thana: Sankrail, Howrah, WEST BENGAL, India, PIN - 711302, by caste Hindu, by Profession House wife, 3. Mr Gourhari Maity, Son of Late Gunadhar Maity, P.O: Andul Mouri, Thana: Sankrail, Howrah, WEST BENGAL, India, PIN - 711302, by caste Hindu, by Profession Business, 4. Mr Debasis Maity, Son of Mr Gourhari Maity, P.O: Andul Mouri, Thana: Sankrail, Howrah, WEST BENGAL, India, PIN - 711302, by caste Hindu, by Profession Business, 5. Mr Samar Jana, Son of Mr Nandalal Jana, P.O: Suvorara, Thana: Panchla, Howrah, WEST BENGAL, India, PIN - 711302, by caste Hindu, by Profession Business, 6. Mr Rajkumar Denria, Son of Late Niranjan Denria, P.O: Jatani, Thana: JATNI, Khordha, ORISSA, India, PIN - 752050, by caste Hindu, by Profession Business, 7. Mr Sankar Ghosh, Son of Late Santosh Ghosh, P.O: Andul Mouri, Thana: Sankrail, Howrah, WEST BENGAL, India, PIN - 711302, by caste Hindu, by Profession Business

Indetified by Mr Tanmoy Manna, , , Son of Mr Mahadeb Manna, Jujarsaha, P.O: Jujarsaha, Thana: Panchla, , Howrah, WEST BENGAL, India, PIN - 711302, by caste Hindu, by profession Others

Sanchale Man A

Panchali Munshi
DISTRICT SUB-REGISTRAR
OFFICE OF THE D.S.R. - II HOWRAH

Howrah, West Bengal

On 31-05-2023

Certificate of Admissibility(Rule 43, W.B. Registration Rules 1962)

Admissible under rule 21 of West Bengal Registration Rule, 1962 duly stamped under schedule 1A, Article number: 23 of Indian Stamp Act 1899.

Payment of Fees

Certified that required Registration Fees payable for this document is Rs 1,53,182.00/- (A(1) = Rs 1,53,136.00/- ,E = Rs 14.00/- ,H = Rs 28.00/- ,M(b) = Rs 4.00/-) and Registration Fees paid by Cash Rs 0.00/-, by online = Rs 1,53,182/- Description of Online Payment using Government Receipt Portal System (GRIPS), Finance Department, Govt. of WB Online on 15/05/2023 4:10PM with Govt. Ref. No: 192023240054108051 on 15-05-2023, Amount Rs: 1,53,182/-, Bank: State Bank of India (SBIN0000001), Ref. No. CKW9199592 on 15-05-2023, Head of Account 0030-03-104-001-16

Payment of Stamp Duty

Certified that required Stamp Duty payable for this document is Rs. 76,588/- and Stamp Duty paid by Stamp Rs 5,000.00/-, by online = Rs 71,588/-

Description of Stamp

1. Stamp: Type: Impressed, Serial no 3985, Amount: Rs.5,000.00/-, Date of Purchase: 15/05/2023, Vendor name:

Description of Online Payment using Government Receipt Portal System (GRIPS), Finance Department, Govt. of WB Online on 15/05/2023 4:10PM with Govt. Ref. No: 192023240054108051 on 15-05-2023, Amount Rs: 71,588/-, Bank: State Bank of India (SBIN0000001), Ref. No. CKW9199592 on 15-05-2023, Head of Account 0030-02-103-003-02

Sunchale Munch

Panchali Munshi DISTRICT SUB-REGISTRAR OFFICE OF THE D.S.R. - II HOWRAH Howrah, West Bengal

Certificate of Registration under section 60 and Rule 69.

Registered in Book - I

Volume number 0513-2023, Page from 124579 to 124616

being No 051304619 for the year 2023.



Digitally signed by Panchali Munshi Date: 2023.06.07 12:00:47 +05:30 Reason: Digital Signing of Deed.

Sunchale Mundi

(Panchali Munshi) 2023/06/07 12:00:47 PM DISTRICT SUB-REGISTRAR OFFICE OF THE D.S.R. - II HOWRAH West Bengal.

(This document is digitally signed.)